Department of Engineering Tim Bryan, P.E., County Engineer 3137 South Liberty Street, Canton, MS 39046 Office (601) 790-2525 FAX (601) 859-3430

MEMORANDUM

December 8, 2023

To: Sheila Jones, Supervisor, District I
Trey Baxter, Supervisor, District II
Gerald Steen, Supervisor, District III
Karl Banks, Supervisor, District IV
Paul Griffin, Supervisor, District V

From: Tim Bryan, P.E., PTOE

County Engineer

Re: Comcast Cable Utility Permit

County Road Name, Autumn Drive

The Engineering Department recommends approval of the permit application for Comcast Cable place 1700' of underground cable along and across Autumn Drive and the following county roads listed below:

- Stribling Road
- Catlett Road
- Autumn Cove
- Crested Cove
- Autumn Hi
- And Crestwood Place

Revised: 2/14/2019



PERMIT APPLICATION FOR THE CONSTRUCTION OR ADJUSTMENT OF A UTILITY WITHIN COUNTY ROAD RIGHT-OF-WAY

<u>Utility Information:</u> Utility Name: <u>COMCAST CABLE</u>	
Address: 111 LUEBIRDIA LN	City/State/Zip: _Madison, MS 39110
Contact Person: <u>BRITTANY GREEN</u>	Contact's Phone: <u>615-522-4346</u>
<u>Project Information:</u> County Road Name: <u>LUEBIRDIA LN</u> (If located within more	AUTUMN DRIVE than one road right-of-way, use Appendix 1 for additional descriptions)
Beginning Location: <u>32.533890,-90.135263</u> Ending	g Location: <u>32.534363,-90.139267</u>
Length of Project: <u>1700′</u> Section: <u>18</u>	Township: 8 N Range: Principal Meridian
Description of Work: <u>COMCAST WILL START BY BORING TO UNDERGROUND CABLE ALONG AND ACROSS LUEBIRDIA LN.</u>	EXISTING PED THEN PLACE 1700' OF

Whereas the above stated Utility makes application to the **Madison County Board of Supervisors** for a Construction Permit.

Attached hereto are drawings and plans for the construction of the above facilities located within Madison County owned public

Check Box if Appendix 1 is to be included as a part of this Application

Attached hereto are drawings and plans for the construction of the above facilities located within Madison County owned public rights-of-way. Once stamped by the Madison County Engineering Department, these plans shall not be changed or altered without written approval of the County Engineer, or his representative. A copy of the approved permit and plans shall be on-site at all times during construction.

The Applicant Utility shall comply with all policies, procedures and construction practices as outlined in *A Policy for The Accommodation of Utility Facilities within the Right-of-Way of all Public County Roads* (hereinafter referred to as the "Policy"), as adopted on November 1, 2005, by the **Madison County Board of Supervisors**, and which is hereby made a part of this Application Agreement.

If facilities are to be located within the Rights-of-Way of the County-Federal or State Aid System, Applicant Utility also agrees to comply with applicable provisions of *S.O.P. No. SA II-2-8, Accommodation of Utilities on Rights-of-Way,* issued by the State Aid Engineer and dated July 1, 2005.

The Applicant Utility understands and agrees that, except as herein granted, no right, title, claim, or easement to said road right-of-way is granted by the issuance of this permit. If this Utility is listed in the general provisions of the Policy, it will be adjusted to comply with same without cost to the County, unless the variance from the Policy has been approved by the granting of the Permit pursuant to this Application.

The Applicant Utility further understands that the Utility's engineering, plant, or other personnel will be responsible for the staking and construction supervision of the work set out above and as shown on the attached plans. If work impacts traffic in any way, the appropriate traffic control shall be installed per the *Manual of Uniform Traffic Control Devices*, Latest Edition.

The Applicant Utility understands that the County Engineer, or his representative, may issue a Stop Work Order at any time if it is deemed that site conditions are not suitable for construction or if any of the requirements of this permit are not being met.

Many County Roads have variable Rights-of-Way and/or no Right-of-Way at all and are maintained under a Prescriptive Easement. It is the sole responsibility of the Applicant Utility to verify the existence and limits of public rights-of-way. If none exists, it is the

responsibility of the Applicant Utility to acquire an easement for their Facilities from the applicable property owner(s). Madison County in no way verifies the limits of Right-of-Way as shown on the permit application.

The Applicant Utility shall be responsible for all future maintenance and repair of the facilities installed under this permit. The Applicant Utility shall make future adjustments to, or relocate, the facilities located within road or highway right-of-way when required for road or highway widening or other road or highway construction at no cost to Madison County. The Applicant Utility shall relocate said utilities within sixty (60) days of notification by County by registered mail, return receipt requested, unless otherwise designated by the County Engineer. Further, any maintenance, repair, or construction shall be done in such a manner as to occasion no unreasonable interference with the normal flow and safety to traffic and at the expense of the utility company. When reasonable care has been taken to locate said utility facilities within the right-of-way, the Applicant Utility understands that any damages caused by routine maintenance and construction by County forces shall be borne by the Applicant Utility.

The Applicant Utility further agrees to indemnify and hold Madison County harmless for any and all claims, accidents, damages, liabilities and expenses occasioned wholly, or in part, by any act or omission of applicant, its agents or employees. In case County shall, without fault on its own part, be made a party to any litigation commenced by or against applicant, then applicant shall protect and hold County harmless, and shall pay all costs, expenses and reasonable attorney's fees incurred or paid by County in connection with said litigation.

connection with said litigation.		
All underground facilities shall be installed at a depth equ	al to or greater than 48" below the	lowest adjacent grade.
All pipes carrying liquid shall be encased under County m	aintained roads.	
WITNESS the signature of the Applicant this the	day of	, 20
	By:Brittany (Greenopplicant Signature)
		COORDINATOR
Note: Applicant must be an employee of the Utility nat recognize a Contractor, Subcontractor, Agent, or Con for all work performed under this application.		
I, or my authorized representative, have reviewed plans submitted by the Applicant meet the requirent the Right-of-Way of all Public County Roads.		
	Ву:	
AGREED TO AND APPROVED BY:		Bryan, P.E. nty Engineer
	Date:	
Madison County Board President		

ENTERED INTO THE MINUTES OF THE BOARD OF SUPERVISORS OF MADISON COUNTY, MISSISSIPPI ON THIS

, 20

DAY OF _____

Appendix 1

County Road Name: <u>STRIBLING F</u>	<u>{D</u>	
Beginning Location: 32.537626,-	90.136922	Ending Location: <u>32.537621,-90.136486</u>
Length of Project: <u>141′</u>	Section: <u>18</u>	2 EAST Choctaw Township: <u>8 NORTH</u> Range: <u>Principal M</u> eridian
Description of Work: <u>COMCAST V</u> STRIBLING RD TO THE NEXT EXIS		ING POLE THEN PLACE 141' OF OVERLASH EAST ALONG
County Road Name: <u>CATLETT RD</u>		
Beginning Location: 32.537621,-9	90.136486	Ending Location: 32.534342,-90.135149 2 EAST Choctaw
Length of Project: 1425'	Section: <u>18</u>	Township: 8 NORTH Range: Principal Meridian
Description of Work: <u>COMCAST VALONG CATLETT RD.</u>	VILL START AT EXIST	ING POLE THEN PLACE 1425' OF OVERLASH SOUTH
County Road Name: <u>AUTUMN C</u>	V	
Beginning Location: 32.534109,-	90.136660	Ending Location: 32.533830,-90.136825
Length of Project: 246′	Section: <u>18</u>	2 EAST Choctaw Township: 8 NORTH Range: Principal Meridian
Description of Work: <u>COMCAST VAROUND THE CULDESAC</u>	VILL START BY BORIN	NG TO EXISTING PED THEN PLACE 246' OF CABLE
County Road Name: CRESTED CV	=	
Beginning Location: 32.534242,-		Ending Location: 32.533817,-90.137919 2 EAST Choctav
Length of Project: <u>270'</u>	Section: <u>18</u>	Township: 8 NORTH Range: Principal Meridia
Description of Work: COMCAST VAROUND THE CULDESAC.	VILL START BY BORIN	NG TO EXISTING PED THEN PLACE 270' OF CABLE
County Road Name: <u>AUTUMN H</u>	<u> </u>	
Beginning Location: 32.534237,-	90.138633	Ending Location: 32.533871,-90.138938
Length of Project: 250'	Section: <u>18</u>	2 EAST Choctaw Township: <u>8 NORTH</u> Range: <u>Principal Me</u> ridian

Description of Work: COMCAST WILL AROUND THE CULDESAC	L START BY BORING	TO EXISTING PED THEN PLACE	E 250' OF CABLE
County Road Name: CRESTWOOD P	LACE		
Beginning Location: 32.534431,-90.	137646 Section: 18	Ending Location: 32.535838,-9	90.138227 2 EAST Choctav Range: <u>Principal Me</u> ridia
Description of Work: COMCAST WIL ALONG THE CRESTWOOD PLACE RD		TO EXISTING PED THEN PLACE	E 1566' OF CABLE



PREPARED BY:
NWA COMMUNICATIONS
5553 HWY 145
SHANNON, MS 38868
LANE WATTS / 662-687-1044
lwatts@nwautilities.com
permits@nwautilities.com

SUBMITTED ON BEHALF OF:
COMCAST COMMUNICATIONS

121 MARKETRIDGE DR RIDGELAND, MS 39517
BRITTANY GREEN / 615-522-4346
brittany green2@comcast.com



ENGINEERED FOR:





DISCLAIMER

THESE DRAWINGS AND SPECIFICATIONS
BEING ISSUED IN STRICT
CONFIDENCE AND SHALL NOT BE
REPRODUCED,
COPIED, OR USED FOR ANY PURPOSE
WITHOUT SPECIFIC WRITTEN PERMISSION

PROJECT TOTAL FOOTAGES

NEW AERIAL BUILD

NEW OVERLASH

1425' NEW BURIED 4032'



MATERIAL LIST

MATERIAL LIST	
DESCRIPTION	QUANTITY

PROJECT IDENTIFICATION

JB #: JB0001420396

ADDRESS: 111 LUEBIRDIA LN

CITY, STATE, ZIP: MADISON MS 39110

COORDINATOR: BRITTANY GREEN

COUNTY: MADISON

DATE: 12-5-23 REVISION: 0

SHEET 1 OF 9

LEGEND

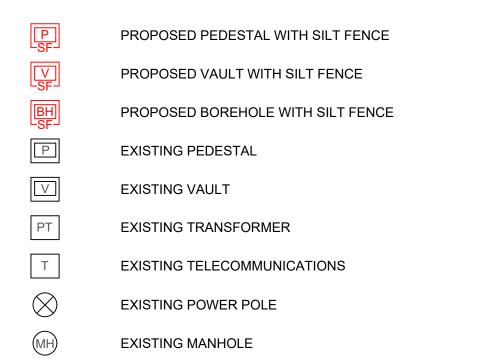
LINE TYPES

PROPOSED UNDERGROUND PROPOSED AERIAL **EXISTING CONDUIT EDGE OF TRAVEL** CENTERLINE LANE DIVIDER RIGHT OF WAY DRIVEWAY FENCE LINE PROPERTY LINE **SIDEWALK** RAILROAD WATER **SEWER** GAS STORM DRAIN **TELECOMMUNICATIONS POWER** —UNK—— UNKNOWN UTILITY

ABBREVIATIONS

EOP **EDGE OF PAVEMENT** R/W **RIGHT OF WAY** R RISER SD STORM DRAIN S/W SIDEWALK HDPE HIGH DENSITY POLYETHYLENE STA. STATION NUMBER **TELCO TELECOMMUNICATIONS** НН HANDHOLE D/W **DRIVEWAY** CONC. **CONCRETE** F/O FIBER OPTIC EC **EXISTING CONDUIT**

SYMBOLS



WATER VAULT

RISER





PROPOSED ANCHOR



EXISTING ANCHOR



STORM DRAIN SYMBOLS





STORM DRAIN SYMBOLS



ADA RAMP



NORTH ARROW



FIRE HYDRANT



ENGINEERED FOR:





DISCLAIMER

THESE DRAWINGS AND SPECIFICATIONS BEING ISSUED IN STRICT CONFIDENCE AND SHALL NOT BE REPRODUCED, COPIED. OR USED FOR ANY PURPOSE WITHOUT SPECIFIC WRITTEN PERMISSION

PROJECT TOTAL FOOTAGES

NEW AERIAL BUILD

NEW OVERLASH 1425'

NEW BURIED 4032'

N	
)

MATERIAL LIST

DESCRIPTION	QUANTITY

PROJECT IDENTIFICATION

JB #: JB0001420396 ADDRESS: 111 LUEBIRDIA LN

CITY, STATE, ZIP: MADISON MS 39110

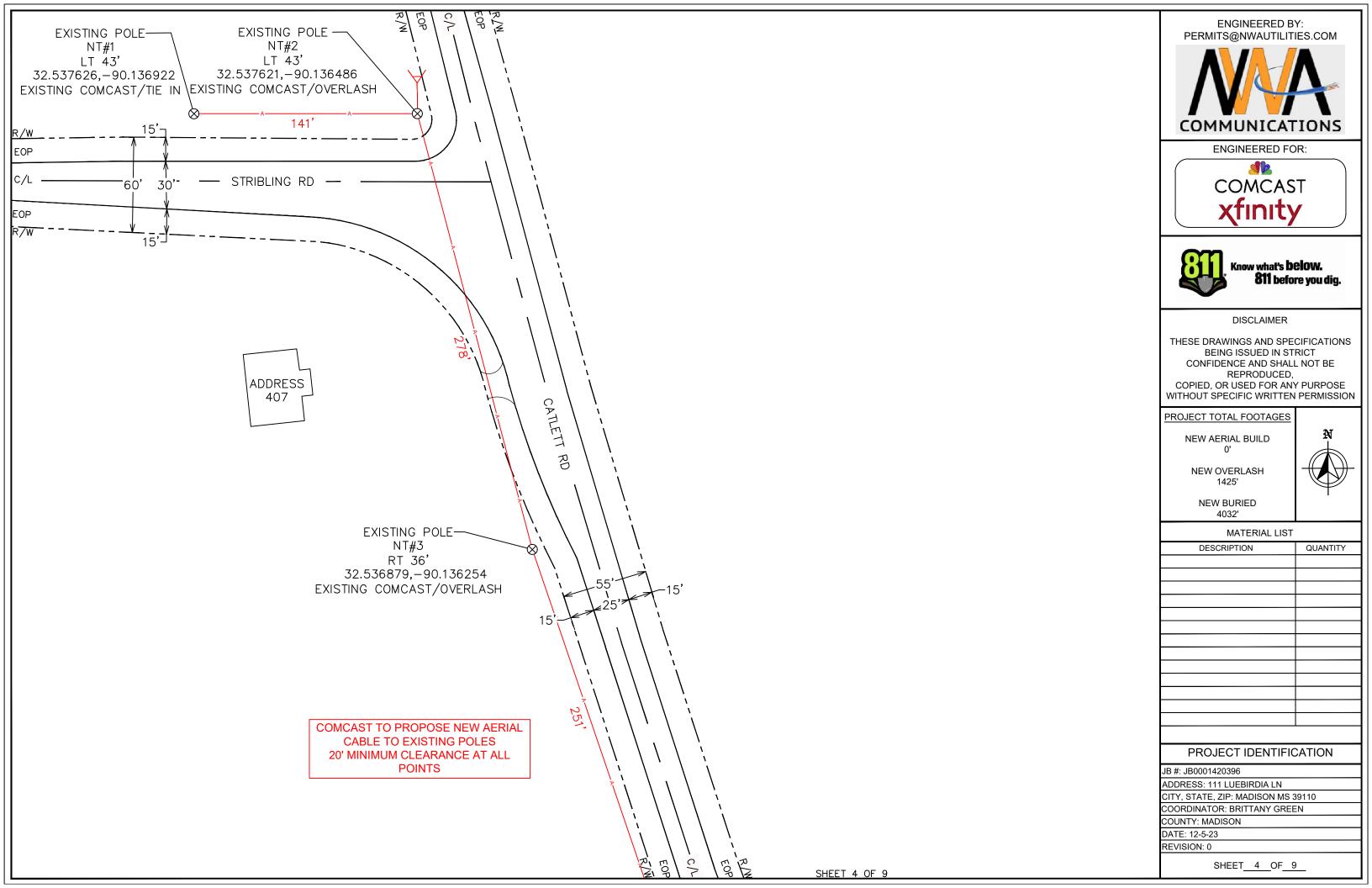
COORDINATOR: BRITTANY GREEN

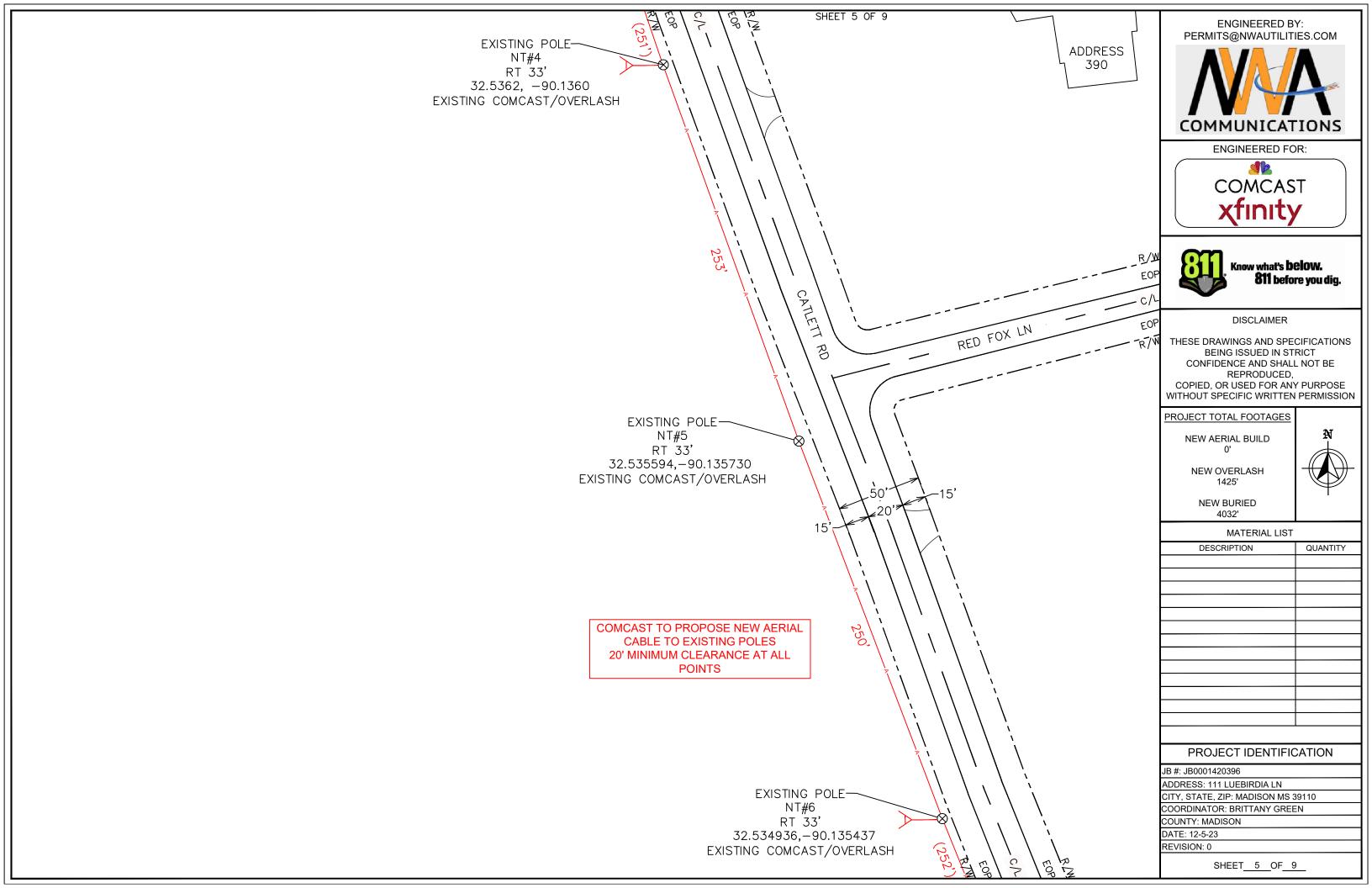
COUNTY: MADISON

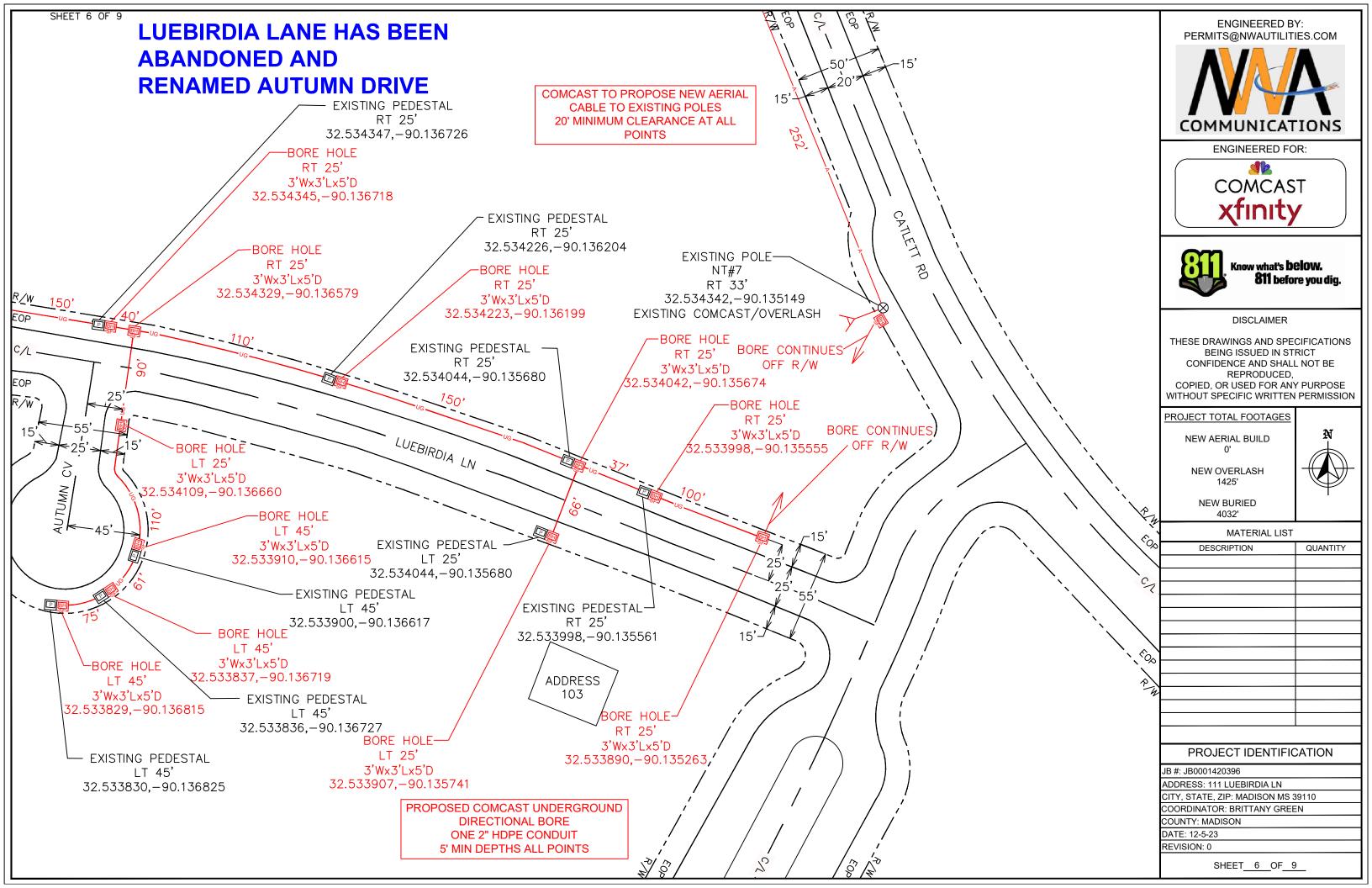
DATE: 12-5-23 REVISION: 0

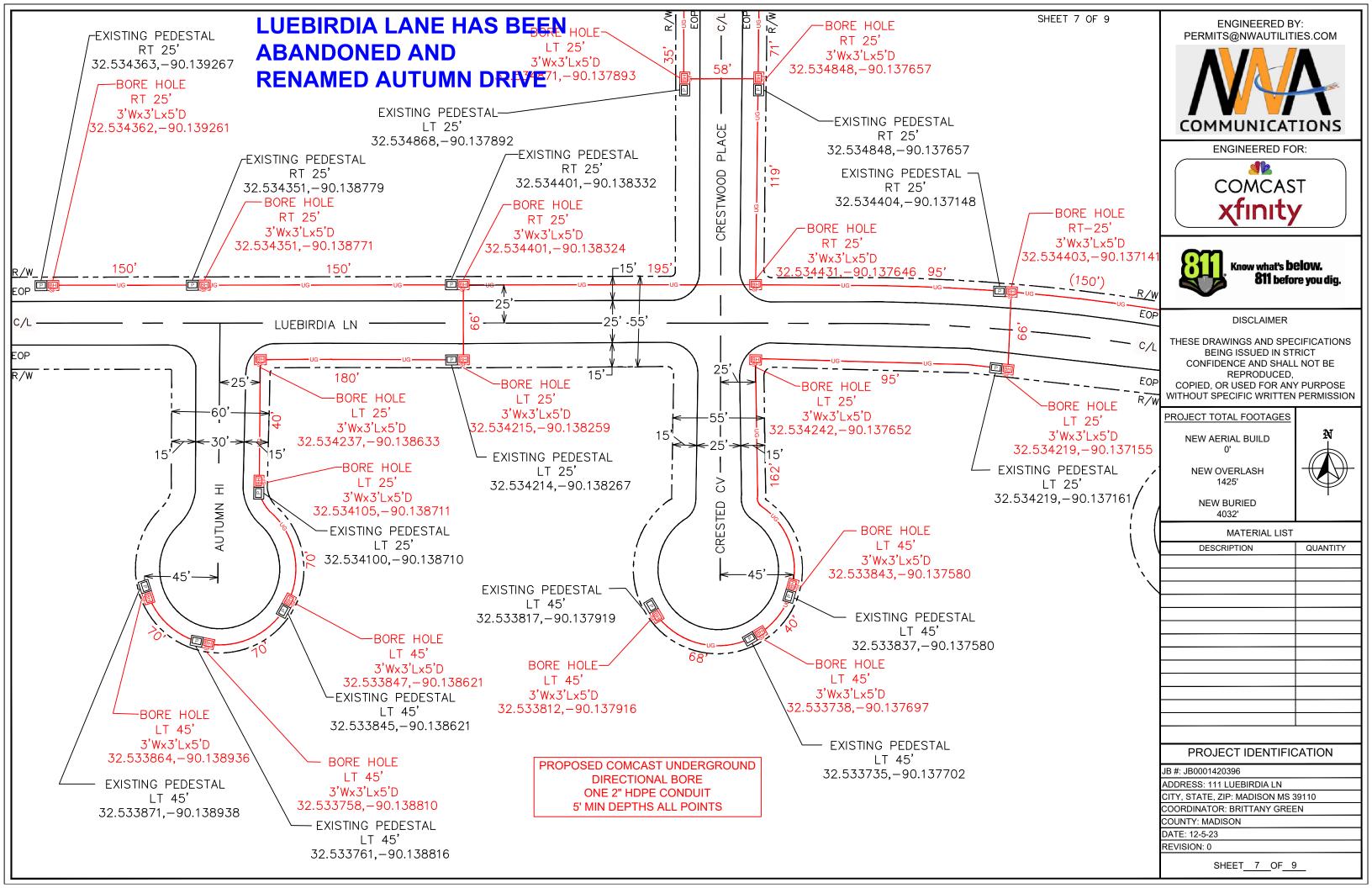
SHEET 2 OF 9

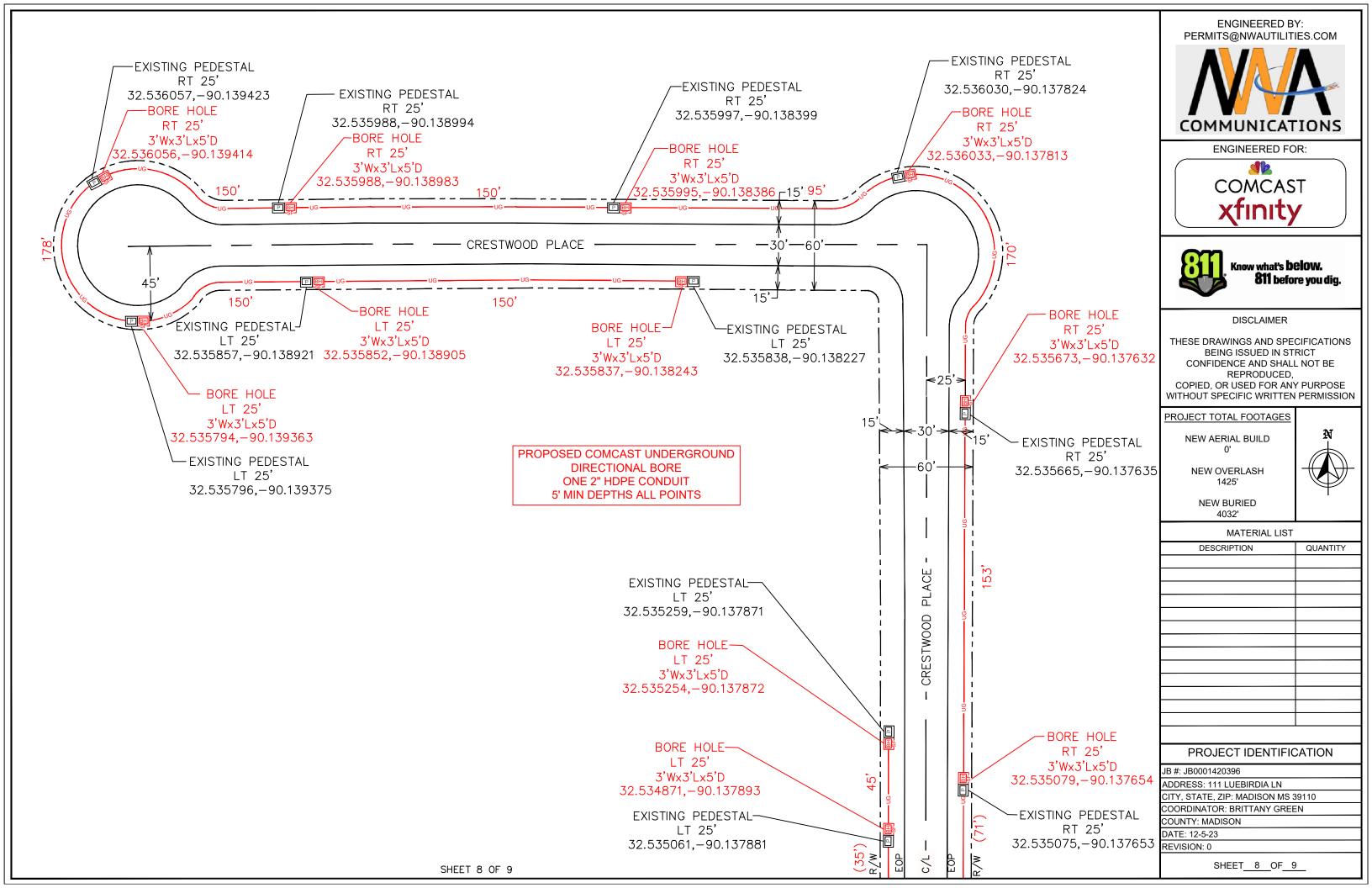


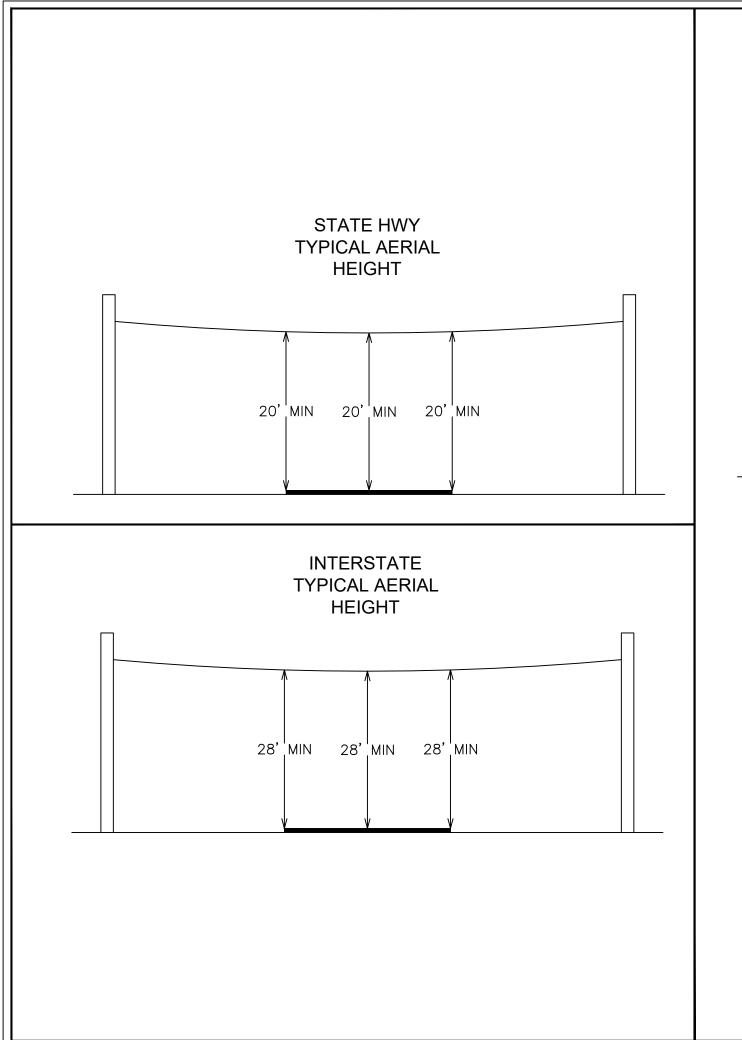


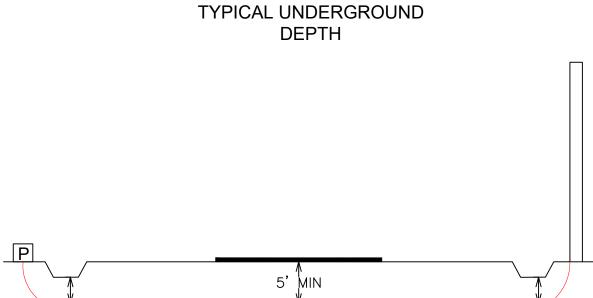












5' MIN-



ENGINEERED FOR:





DISCLAIMER

THESE DRAWINGS AND SPECIFICATIONS
BEING ISSUED IN STRICT
CONFIDENCE AND SHALL NOT BE
REPRODUCED,
COPIED, OR USED FOR ANY PURPOSE
WITHOUT SPECIFIC WRITTEN PERMISSION

PROJECT TOTAL FOOTAGES

NEW AERIAL BUILD

5' MIN-

NEW OVERLASH 1425'

NEW BURIED

4032'

MATERIAL LIST		
DESCRIPTION	QUANTITY	

PROJECT IDENTIFICATION

JB #: JB0001420396

ADDRESS: 111 LUEBIRDIA LN

CITY, STATE, ZIP: MADISON MS 39110

COORDINATOR: BRITTANY GREEN

COUNTY: MADISON

DATE: 12-5-23 REVISION: 0

SION: 0

SHEET 9 OF 9